### Distribution and Habitat Use by Asian Elephants (*Elephas maximus*) in a Coffee-Dominated Landscape of Southern India

Tropical Conservation Science Volume 12: 1–12 © The Author(s) 2019 Article reuse guidelines: sagepub.com/journals-permissions DOI: 10.1177/1940082918822599 journals.sagepub.com/home/trc



# Vinod Krishnan<sup>1</sup>, Mavatur Ananda Kumar<sup>1</sup>, Ganesh Raghunathan<sup>1</sup>, and Sreedhar Vijayakrishnan<sup>1,2</sup>

#### Abstract

Understanding the impacts of land-use mosaics on elephant distribution and the patterns of habitat use is essential for their conservation in modified landscapes. We carried out a study in 205 villages, covering 610 km<sup>2</sup> of plantation–agriculture–forest mosaic of Hassan–Madikeri divisions in southern India, an area of intense human–elephant interactions. We monitored elephant movements, crop damage incidents, and human casualties on a daily basis for a 2-year period (2015–2017) to understand the patterns of elephant distribution across the landscape and habitat-use patterns, resulting in 1,117 GPS locations across six major habitats. Elephants were distributed across the landscape in the first year, but a high concentration of locations were noticed toward northern part of the study area during the second year, owing to clear felling of trees and installation of barriers around coffee plantations, causing an overall shift in their distribution. Investigations into habitat use by elephants revealed that during the day, elephants preferred *monoculture refuges* of acacia, eucalyptus, and so on, and forest fragments, avoiding reservoir, coffee, roads, and habitations. At night, agricultural lands were used more frequently while moving between refuges compared with forest fragments and habitations. Seasonally, forest fragments and agriculture were used significantly more during dry and wet, respectively. Across years, use of monoculture refuges and coffee increased with a corresponding decrease in the use of forest fragments and agriculture. In areas devoid of forest habitats, retention of monoculture refuges which provide shelter for elephants and facilitating free movement through open habitats may help minimize human–elephant conflict and promote coexistence in such land-use mosaics.

#### **Keywords**

asian elephant, agriculture, coffee, forest fragment, land-use matrix, monoculture refuges

#### Introduction

Human developmental activities that transform natural habitats to productive agricultural landscapes and plantations have threatened vast expanse of forest areas and biodiversity. In India, large-scale conversion of natural habitats to production or plantation landscapes has resulted in substantial loss of forest cover and created islands of forests in the Western Ghats (Garcia et al., 2009; Jha, Dutt, & Bawa, 2000; Mudappa, Kumar, & Raman, 2014), a biodiversity hot spot. The resulting fragmentation of natural habitats and increasing anthropogenic pressures, such as presence and expansion of human settlements, agriculture, livestock grazing, encroachments, and so on, has created opportunities for greater contact between people and wildlife, often leading to human-wildlife conflict. Considering that Asian elephants range widely outside protected areas (PAs) into regions of high human density, understanding

**Corresponding Author:** 

Creative Commons Non Commercial CC BY-NC: This article is distributed under the terms of the Creative Commons Attribution-NonCommercial 4.0 License (http://www.creativecommons.org/licenses/by-nc/4.0/) which permits non-commercial use, reproduction and distribution of the work without further permission provided the original work is attributed as specified on the SAGE and Open Access pages (https://us. sagepub.com/en-us/nam/open-access-at-sage).

<sup>&</sup>lt;sup>1</sup>Nature Conservation Foundation, Mysore, Karnataka, India

<sup>&</sup>lt;sup>2</sup>National Institute of Advanced Studies, Indian Institute of Science, Bangalore, Karnataka, India

Received 29 September 2018; Revised 10 December 2018; Accepted 11 December 2018

Mavatur Ananda Kumar, Nature Conservation Foundation, 3076/5, IV Cross, Gokulam Park, Mysore, Karnataka 570002, India. Email: anand@ncf-india.org

their distribution and the influence of anthropogenic and natural habitats on species use of areas is of paramount importance for management of elephants in altered landscapes (Leimgruber et al., 2003; Madhusudan et al., 2015).

In India, a sizable percentage of the human population lives inside or at the fringes of elephant habitats, on which their livelihoods are dependent (Banerjee & Madhurima, 2013). Outside India too, Asian elephant habitats are under constant threat from the expansion of agriculture and other developmental activities resulting in the fragmentation of natural habitats (Blake & Hedges, 2004; Leimgruber et al., 2003). These fragmented habitats too are under extensive regimes of anthropogenic pressures (e.g., livestock grazing, fuel wood gathering) that compromise its ability to sustain elephants. Pocketed elephant populations with reduced access to resources have thus been pushed out of their natural habitats into adjoining human-modified habitats, leading to intense human-elephant conflicts (Desai, 1991; Madhusudan, 2003). Complicating matters further is the phenomenal ability of elephants themselves to learn and adapt to changes taking place within their ranges, which has also contributed to an increase in overlap and interactions between people and elephants.

The state of Karnataka holds the largest Asian India elephant population in (MoEF, 2017). The villages of the Alur-Sakleshpur-Kodlipet region in Karnataka is dominated by coffee plantations with paddy farms and negligible natural habitat coverage, contiguous with the coffee belt of the Coorg region in the Western Ghats. This region has witnessed intense conflicts owing to around 30 elephants in the recent past (Karnataka Elephant Task Force [KETF], 2012), which forced the state government to implement the recommendation of the elephant task force committee to carry out capture and removal of 22 elephants in 2014 as a measure to mitigate human-elephant conflict (KETF, 2012). Despite such a reactive measure, the area was recolonized by elephants within a year, leading to continued pattern of crop damage and loss of human life.

Elephants, being generalist species, have the capacity to adapt ecologically and behaviorally in modified landscapes. Their use of a mosaic of natural and modified habitats is often determined by resource availability, extent of area available, vegetation type, and pressures associated with modified landscapes (Bal, Nath, Nanaya, Kushalappa, & Garcia, 2011; Fernando et al., 2005; Pillay, Johnsingh, Raghunath, & Madhusudan, 2011; Srinivasaiah, Anand, Vaidyanathan, & Sinha, 2012). Factors such as composition of habitat mosaics, their spatial arrangements, and resource quality influence elephants' preference and selection of habitats (Okello, Njumbi, Kiringe, & Isiiche, 2015). Studies have also shown that factors such as availability of water and nutritional contents in forage determine elephants' habitat use and their range patterns in wet and dry seasons (Chamaille-James, Valeix, & Fritz, 2007; Osborn & Parker, 2003; Pastorini, Nishantha, Janaka, Isler, & Fernando, 2010). In fragmented landscapes, remnant forest patches and habitats with tree cover could provide important food resources and serve as refugia for many wildlife species including elephants outside PAs (Bal et al., 2011; Graham, Douglas-Hamilton, Adams, & Lee, 2009; Mudappa & Raman, 2007). Thus, in such habitats, information on elephant distribution, their use of habitats, and interactions with humans is crucial to coexistence in areas that currently witness severe conflict.

In this article, we focused on (a) overall distribution of elephants across villages in Alur–Sakleshpur–Kodlipet region and (b) habitat use by elephants and their preference of natural or anthropogenic habitats in a coffee- to paddy-dominated landscape. Results from this study may be helpful for the management and conservation of elephants in other human-dominated landscapes.

#### **Materials and Methods**

#### Study Area

The southern Indian state of Karnataka, which intersects the Western and Eastern Ghats, presently harbors about 5,300 to 6,200 wild elephants over an area of 14,500 km<sup>2</sup>, which is about one fifth of the elephant population of the country (KETF, 2012). The region bounded by the Hassan and Madikeri divisions of Karnataka, Western Ghats, largely comprises of coffee plantations and paddy fields with forest fragments ranging from 150 to 300 ha in size. The chosen study area comprises of 205 villages located in the Alur, Sakleshpur, and Somwarpet Taluk, covering an area about  $619 \text{ km}^2$ . The study region is home to nearly 30 elephants and over 100,000 people dependent on coffee plantations and agriculture for their livelihoods. The area is dominated by coffee plantations in the upslope areas, with paddy grown in the valleys. Human presence and activity in coffee was noticed throughout the year, while in paddy habitat, agricultural activity peaked seasonally between August and January. Most of the coffee is owned by small growers (less than 10 ha; Market Research & Intelligence Unit Coffee Board, 2016) who also cultivate paddy; however, there are also a few big national and multinational companies such as Tata Coffee Limited and Indian Builders Corporation that own coffee plantations here. There are several forest fragments, monoculture plantations including Acacia, teak, and Eucalyptus, and a few abandoned coffee plantations in the study region, where human presence and activity is minimum. Elephants in the region invariably forage or move through plantations and subsistence agriculture, which inevitably results in high incidence of conflicts (Appayya & Desai, 2007).

#### Study Design and Methods

Tracking and distribution of elephants. We tracked elephants through direct observations, or indirect signs such as fresh dung, tracks, feeding signs, and incidents of damage to property, on daily basis for 2 years between 2015 and 2017. On each day, we located elephants in the study area using information gathered from local informants and from the previous days tracking. During the daily tracking, which was carried out by a team of researchers and field assistants, a GPS reading was taken at each elephant presence or signs; elephant locations during the night were obtained early the next morning based on information from the previous day. Along with GPS locations collected during the tracking of elephants, we have also recorded village name and habitat type. This GPS data were used to map and describe the distribution patterns and intensity of use of villages by elephants in the study area. Identification of elephants was carried out using photographs and physical markings such as ear shape, persistent lumps, cuts on tail or ears, degree of ear folding, and so on (de Silva et al., 2013; Goswami, Madhusudan, & Karanth, 2007; Moss, 2001).

Habitat stratification of the study region. We have stratified the study area into six major habitat types (Figure 1(a) and (b)), which are listed as follows:

*Coffee: A predominant commercial crop* covering an area of 24,525.9 ha or 39.9% of the study area.

Agriculture: The agriculture habitat is primarily dominated by paddy with seasonal crops of maize, ginger, and so on. It covers an area of 800 ha or 12.9% of the study area.

*Monoculture refuge:* The monoculture refuge habitat includes Acacia, teak and *Eucalyptus* plantations, and coffee plantations that have been abandoned for over 10 years. This habitat covers 216.9 ha or 0.3% of the study area.

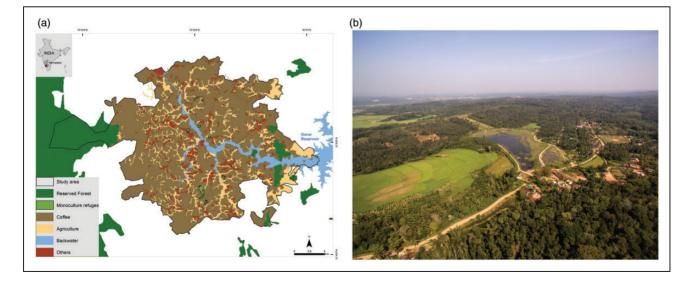
*Natural vegetation:* Natural vegetation includes all reserved forests, making up 4,707.07 ha or 7.6% of the study area.

*Backwaters:* The backwaters habitat is comprised entirely of the backwater area of the Hemavati Reservoir and forms 2,226.51 ha or 3.6% of the study area.

*Others:* Others includes townships, residential clusters in villages, open livestock grazing areas, and roads, forming 22,321 ha or 36% of the study area.

The study region receives both the southwest and northeast monsoons, between June and November every year. Hence, each year was divided into two main seasons: dry and wet. The dry season lasts from December to May, and wet season spans between June and November.

*Analysis.* To standardize the data, as the number of GPS locations collected each day would vary, and we could not always avoid spatial autocorrelation between sampling points on field, we used a randomization procedure to select only one out of the multiple GPS locations taken in each 12-h day and 12-h night period. Thus, of the total of 1,765 elephant locations, we have used a subset of 1,117 locations (2015–2016: 407 of 741 locations and 2016–2017: 710 of 1,024 locations) for the purpose of analysis.



**Figure I.** (a) Map of the study area showing mosaic of natural and anthropogenic habitats in Alur–Sakaleshpur–Kodlipet region. (b) Aerial image of the land-use mosaic of the study area (right panel). Photo credit: Kalyan Varma.

To understand the overall distribution of elephants, we overlaid the GPS data set onto a map of the study area. To further estimate the intensity of use of villages by elephants, we first calculated the density of GPS locations in square-kilometer grids within each village boundary and then calculated a mean density, representing intensity of use, for each village. To visually represent differences in intensity of use of villages by elephants, we created a color-coded map using Arc GIS version 9. We have also performed cluster analysis, in Geographical Data Analysis (GeoDa) 1.12 software, developed by Anselin et al., (2006), to identify the hot spots or high mean density of elephants per village, across villages. We have tested for significance in the difference between cold- and hot-spot clusters in the study area, for both years, using the K-means clustering method with two predefined clusters (Cluster 1 is cold spots and Cluster 2 is hot spots) and 1,000 iterations. We used a ratio of between-clusters sums of square errors to total sums of square errors (SSE ratio) as a measure of cluster validation, where an SSE ratio nearing 1 suggests high between-cluster variance and low within-cluster variance.

To visualize patterns of elephant distribution in relation to habitat type, we mapped village and habitat extents using a combination of Survey of India topographic sheets, Google Earth maps, and shape files received from the State Forest Department which we verified using GPS locations collected in the field and overlaid the GPS data set. To understand the overall habitat use by elephants, we compared frequencies of observed GPS locations with those that we predicted, based on the area available under each habitat type, using a  $\chi^2$  goodness-of-fit test. To further determine the preference or avoidance of habitats by elephants, we have used the Manly selection ratios (Manly, McDonald, Thomas, McDonald, & Erickson, 2003) by comparing the observed number of elephant locations in each habitat type to those we expect based on the proportion of each habitat type available. Significance of selectivity ratio (wi) was determined using loglikelihood  $\chi^2$  and 95% confidence intervals for each habitat category; a selectivity ratio >1 indicates disproportionate preference, and values <1 indicate avoidance of a habitat (Manly et al., 2003). We have repeated similar analyses for day and night locations to determine the differences in habitat preference or avoidance by elephants in relation to time of the day. We have carried out this analysis using AdehabitatHS package (Calenge, 2011) developed in the R statistics and program environment version 3.5.1 (R Development Core Team, 2018). To determine the seasonal and interannual variation in the use of various habitat types by elephants, we compared the percentage frequency of locations for each habitat type using a  $\chi^2$  contingency table (Zar, 1999).

#### Results

We tracked a herd of elephants and individuals numbering 30, with 8 adult males, 10 adult females, 8 juveniles, and 4 young calves that moved across the fragmented landscape of the study region. Between March 2015 to February 2016 (Year 1) and October 2016 to September 2017 (Year 2), a total of 1,765 elephant locations were obtained, of which we used a subset of 1,117 GPS locations for analysis.

#### Elephant Distribution and Intensity of Use

Although elephants were evenly distributed across villages from north to south, with a concentration of elephants around monoculture plantations during the Year 1, but there was a shift in their distribution with high concentration of elephant locations toward the north in Year 2. (Figure 2(a) and (b)). Mean intensity of elephant locations per unit area increased from Year 1  $(0.67 \pm 0.11)$  to Year 2  $(1.6 \pm 0.41)$  across villages. Cluster analysis revealed clearly identifiable cold spot and hot spots of elephant density (Figure 2(c) and (d)), and although hot spots were present in the southern part of the study area in Year 1, they were not present in Year 2, following a similar pattern as the previous result. A post hoc comparison of clusters across years revealed that clusters were more clearly defined in Year 2 (SSE ratio of 0.9), as compared with Year 1 (SSE ratio of 0.7, Table 1).

## Use of Natural and Anthropogenic Habitats by Elephants

There was a significant variation in overall use of habitats by elephants (Yates  $\chi^2 = 64,030.02$ , df = 5, p < .001, Figure 3(a)). Elephants were seen most frequently in monoculture refuges (45.6%, n = 509). In contrast, coffee (32.8%, n = 366), backwater (0.4%, n = 4), and other habitats (2.1%, n = 24) of townships, vacant areas, and roads were used less frequently. Natural vegetation (6.8%, n = 76) and agriculture (12.4%, n = 138) seem to be used in proportion to the area available.

Bonferroni confidence intervals showed that there was an overall significant positive selection for monoculture refuges by elephants (Manly's selectivity index: wi = 151.9, standard error [SE] = 4.967, p < .001 with adjustment), while coffee (wi = 0.827, Bonferroni SE = 0.035, p < .001), back water (wi = 0.099)SE = 0.05, p < .001), and other habitats (wi = 0,06, SE = 0.012, p < .001) were significantly avoided. However, the use of natural vegetation (wi = 0.895, SE = 0.099, p = .291) and agricultural (wi = 0.958, SE = 0.076, p = .58) habitats did not differ significantly when compared with predicted locations (Bonferroni significance p > .008, Figure 3(b)).

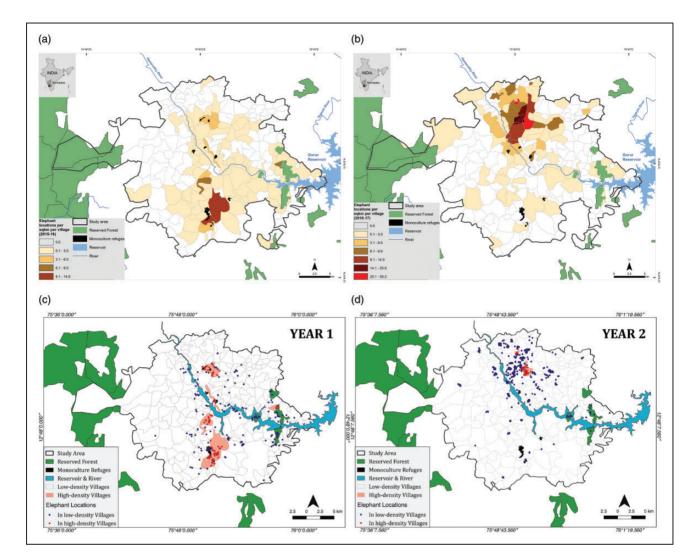


Figure 2. (a and b) Intensity of elephant locations across villages in Year I (left panel) and Year 2 (right panel) in the study region. (c and d) Maps indicating cold and hot spots based on high and low density of elephant locations across villages.

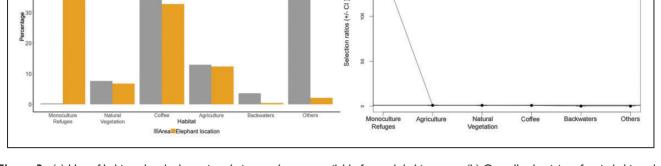
Table 1. Indicating Ratios Within and Between Hot- and Cold-Spot Clusters Based on Sum of Square Estimates in Years 1 and 2 in the Study Region.

		Centroid	Within-cluster SSE	Between-cluster SSE	SSE ratio
Year I	Cluster I (cold spot)	-0.628088	48.2837	783.194	0.703047
	Cluster 2 (hot spot)	1.11834	282.522		
Year 2	Cluster I (cold spot)	-0.414715	137.204	976.652	0.876708
	Cluster 2 (hot spot)	2.1121	0.143364		

Note. SSE = sum of squared error.

Elephants' use of habitats differed significantly in relation to the time of the day ( $\chi^2 = 585.5$ ; df = 5; p < .001, Figure 4(a)). During the day, we observed that a high percentage of elephant locations were in monoculture refugees (58.9%, n = 509) as compared with coffee, agriculture, and other habitats; natural

vegetation (9%, n = 76) was used only during the day, while at night, elephants used agriculture (48.7%) and coffee plantations (47.2%) more frequently. The use of backwater and other habitats was similar irrespective of the time of the day. Selectivity of habitats by elephants during the day was similar to overall habitat use, with



(b)

3

**Figure 3.** (a) Use of habitats by elephants in relation to the area available for each habitat type. (b) Overall selectivity of main habitats by elephants in the Alur–Sakaleshpur–Kodlipet region of Hassan and Madikeri divisions as indexed by Manly selectivity ratio (wi) with 95% confidence intervals.

highly positive selection of monoculture refugees (wi = 199.37, SE = 5.619, p < .001), a significant avoidance of coffee (wi = 0.710, SE = 0.039, p < .001), agriculture (wi = 0.055, SE = 0.022, p < .001), backwater (wi = 0.099, SE = 0.057, p < .001), and other habitats (wi = 0.056, SE = 0.013, p < .001), while natural vegetation (wi = 1.182, SE = 0.129, p = .159) was used in accordance with the availability (Bonferroni p > .008; Figure 4 (b)). At night, elephants selected agriculture positively (wi = 3.776, SE = 0.235, p < .001) but avoided natural vegetation (wi = 0.000, SE = 0.00, p < .001), backwater (wi = 0.103, SE = 0.102, p < .001), and other habitats (wi = 0.072, SE = 0.027, p < .001). Although habitat selection ratios were high for coffee (wi = 1.193, SE = 0.077, p = .012) and monoculture (wi = 3.690, SE = 2.119, p = .204), they were not significantly different from availability of respective habitats (Bonferroni significance p > .008; Figure 4(c)).

### Seasonal and Interannual Difference

Elephants used monoculture habitats more or less similarly in both dry (45.2%) and wet seasons (46%); however, coffee was used more frequently by elephants in dry (35%) than in the wet season (30.2%). While the use of natural vegetation was higher in dry (10.3%) than in wet (2.9%), agriculture was more frequently used during wet season (17.3%) than in the dry season (7.6). This seasonal difference in the use of natural vegetation and agriculture significantly contributed to the overall seasonal use of habitats by elephants ( $\chi^2 = 56.64$ , df = 5, p < .005, Table 2).

We found significant difference in the use of habitats by elephants across years (Pearson's  $\chi^2 = 72.05$ ; df = 5; p < .001, Figure 5). The use of coffee and monoculture plantations increased from 41.3% to 48% and 28.7% to 38.1% in the Year 1 and Year 2, respectively. In contrast, elephant's use of natural vegetation areas decreased substantially from 15% in Year 1 to 2.1% in Year 2, and a marginal decline in agricultural habitat from 13.3% in Year 1 to 11.8% in Year 2. Elephants did not appear to use backwater and other habitats differently over years.

Manly selectivity measure

#### Discussion

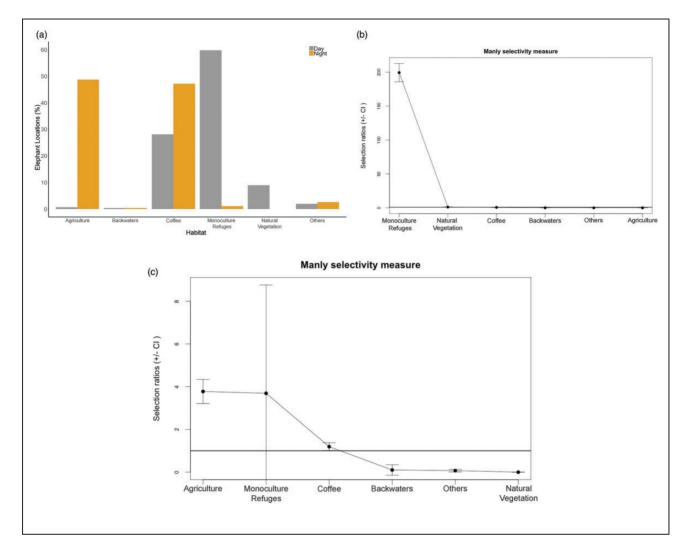
In the context of rapidly declining elephant habitats due to fragmentation and human developmental activities, understanding elephants' distribution and their use of habitats has been of paramount importance for elephant conservation (Jathanna, Karanth, Kumar, Karanth, & Goswami, 2015). India supports the largest Asian elephant population in Asia, but only about 16% of their range forms part of the existing PA network (Leimgruber et al., 2003). Agricultural expansions for subsistence food requirements and cash crop plantations in or adjoining prime elephant habitats have been negatively impacting the survival of elephants in anthropogenic habitats, leading to intense humanelephant conflicts (Graham, Notter, Adams, Lee, & Ochieng, 2010; Kumar, Mudappa, & Raman, 2010; Madhusudan, 2003).

#### Elephant Distribution and Intensity Across Villages

In the coffee- to paddy-dominated habitat mosaic of Hassan, elephant distribution and their intensity of use of villages varied between years. In Year 1 (2015–2016), elephant were distributed across the landscape in a north–south direction with varying degrees of intensity across villages. Large-scale felling of trees in about 350

(a)

50



**Figure 4.** (a) Percentage use of major habitats by elephants during the daytime and nighttime in the study area. (b) Daytime selectivity of habitats as indexed by Manly selectivity ratios (wi) with 95% confidence intervals in the study region. (c) Nighttime selectivity of habitats as indexed by Manly selectivity ratios (wi) with 95% confidence intervals in the study region.

	Dry	Dry	We	et
Habitat	Observed frequency (%)	Expected frequency	Observed frequency (%)	Expected frequency
Monoculture	267(45.2)	269	242(46)	240
Coffee	207(35)	194	159 (30.2)	172
Natural vegetation	61(10.3)	40	15(2.9)	36
Agriculture	45 (7.6)	73	93 (17.7)	65
Backwater	4(0.7)	2	0 (0)	2
Others	7(1.2)	13	17(3.2)	11
Grand total	591	591	526	526

**Table 2.** Frequency of Elephant Locations in Various Habitats During Dry and Wet Seasons in the Coffeedominated Landscape of the Hassan Region.

ha of abandoned coffee estates in the central region of the study area and installation of solar fences around these areas restricted movement of elephants toward villages in northern part in Year 2 (2016–2017). Such drastic changes with the inclusion of physical barriers, the presence of large holdings of coffee (more than 50 acres), scattered acacia plantations, and the absence of forest fragments toward the north resulted in the

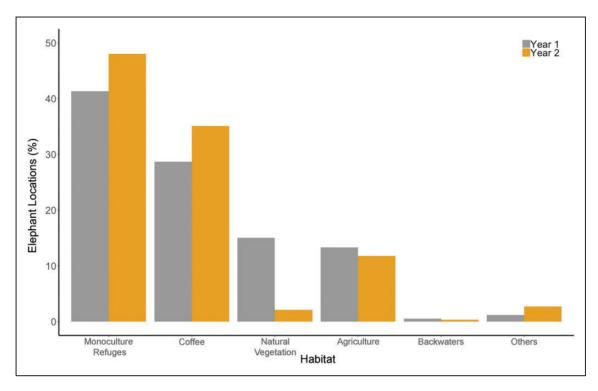


Figure 5. Percentage of elephant locations in various habitats indicating interannual variation between 2015 to 2016 (n = 407) and 2016 to 2017 (n = 710).

increased use of coffee and monoculture refuges and reduced access to natural vegetation habitats for elephants in the second year; this also resulted in an escalation of human–elephant conflict, by deflecting elephants' movements into neighboring anthropogenic areas, as also noticed elsewhere (Fernando et al., 2015). Moreover, reactive measures of elephant drive operations in the face of increased conflict may have adverse impacts on behavior and physiology of elephants (Kumar & Singh, 2010; Vijayakrishnan, Kumar, Umapathy, Kumar, & Sinha, 2018).


#### Elephant Use of Habitat Mosaic

Elephants could potentially range outside PAs, survive in reasonable numbers in human-dominated landscapes, and benefit from forest-agriculture matrices, despite pressures associated with anthropogenic landscapes (Calabrese et al., 2017; Leimgruber et al., 2003; Madhusudan et al., 2015). However, space use by elephants is influenced by distribution of resources, vegetation type, changes in land use, and presence of human disturbance within in their distributional range (Hoare & Du Toit, 1999; Roever, van Aarde, & Leggett, 2012). The study region has been intensively and widely used by breeding herds and males. Overall, elephants preferred monoculture plantations of acacia, eucalyptus, and abandoned coffee and reserved forests remnants more than other habitats when compared with their availability. Hence, retention and protection of existing monoculture and natural vegetation habitats are critical for the survival of elephants in the region.

Elephant usage of habitats was also influenced by the time of the day, with greater usage and high preference for monoculture refuges during daytime, whereas at night, elephants preferred agricultural fields but avoided backwater, natural vegetation, and others. Natural vegetation and monoculture refuges, together, represent less than 8% of the total landscape, contain secondary vegetation with minimum human interference, and play a key role in providing shelter and forage for elephants. Nevertheless, absence of water resources in these habitats may push elephants into neighboring agriculture fields and coffee estates to access water bodies such as tanks or ponds. We also recognize that elephant use of habitats during the day may have been influenced by the activity of people in coffee plantations, agriculture fields, open areas of backwater, and residential units. Graham et al. (2009) indicated that elephants' movement and use of habitats are based on a risk-minimization strategy with concomitant diurnal differences in habitat use, whereby habitats presenting more risk tend to be used more by night than by day. At night, elephants seem to access water in perennial agriculture ponds (Pastorini et al., 2010) and palatable crops such as paddy, maize, and so on, which resulted in crop damage incidents while moving between areas of tree cover (Bal et al., 2011; Sukumar, 1990). Recently, with the initiation of creating water sources for agriculture as a part of state government scheme, there have been many ponds dug to provide water for agricultural crops and coffee estates in the study region. These water bodies may be beneficial for cultivation but may positively influence elephant densities, regulate their movements (Chamaille-James et al., 2007), and impact human-elephant relationships in the study region. Elephants often use agriculture, especially at night in the study region, thus exploring the influence of agricultural ponds and characteristics of crops on elephant distribution and their use of habitats would bring more insight to understanding their use of modified landscapes. However, in the absence of natural vegetation areas, such as forest fragments and monoculture refuges, elephants may be forced to increase their use of coffee, agriculture, and residential areas, which may intensify direct encounters between people and elephants and crop damages in the study region (Figure 6(a)). On the other hand, elephants used habitats such as backwater and others including village residential areas and roads, less frequently at night, probably as a strategy to avoid risks associated with open areas and anthropogenic pressures such as human presence and sand mining activity at night in backwater areas of reservoir (Granados, Weladji, & Loomis, 2012; Srinivasaiah et al., 2012).

#### Seasonal and Interannual Use of Elephants

Elephants' selectivity of habitats vary due to resource availability, vegetation type, human presence, landscape features, and cropping patterns in natural and altered habitats in wet and dry seasons (Granados et al., 2012; Hoare & Du Toit, 1999; Webber, Sereivathana, Maltby, & Lee, 2011). Seasonally, forage availability in natural vegetation habitats and presence of water and grass in coffee seem to influence elephants' use of these habitats more frequently during hotter months of the dry season, which is similar to the patterns found in other studies (Bal et al, 2011; Kumar et al., 2010; Shannon, Mackey, and Slotow, 2013; Sitompul, Griffin, Rayl, & Fuller,



**Figure 6.** (a) Frequent interactions between people and elephants is a regular occurrence in agriculture fields. Photo credit: Ashwin Bhat. (b) Coffee is an important habitat, which provides forage and water for elephants. Photo credit: Vinod Krishnan. (c) Paddy attracts elephants to farm lands which often lead to incidents of crop damage. Photo credit: Vinod Krishnan. (d) Monoculture refuges such as acacia and eucalyptus provide shade and secondary vegetation for elephants in the study region. Photo credit: Rajkumar.

2013; Figure 6(b)). However, in the wet season, elephants used agriculture habitat more frequently than in the dry season. Agriculture is primarily dominated by paddy, grown in the fallow regions amid coffee plantations, as a subsistence seasonal crop which lasts for about 4 to 6 months in a year between August and January, covering most part of wet season. Paddy is known to attract elephants due to its high palatability, a preference for matured crops close to the harvest period (Nyhus & Tilson, 2000; Figure 6(c)), leading to incidents of crop damage (Nyhus & Tilson, 2000; Sukumar, 1990). Elephants, being a generalist species, are known to adapt well in modified landscapes, which have limited natural forage resources in fragmented forests (Kumar, Vijayakrishnan, & Singh, 2018). However, in areas devoid of natural vegetation or limited forage availability in forest fragments amid production landscapes, monoculture refugees play a primary role as shelter, and presence of secondary vegetation and bamboo in these refuges support elephants in both seasons (Figure 6(d)). Future studies focusing on spatial and temporal patterns of forage availability and influence of environmental variables would be necessary to identify the determining factors in elephants' use of natural and human-use landscapes (Lakshminarayanan, Karanth, Goswami, Vaidyanathan, & Karanth, 2015;

**Implications for Conservation** 

Rood, Ganie, & Nijman, 2010; Sitompul et al., 2013).

India, being one of the most populated countries in Asia with the highest number of Asian elephants, also has a sizable population of people live either inside or in close proximity to elephant habitats. Thus, creating exclusive zones for people and elephants may not be practical in most landscapes. Elephants, being habitat generalist, have the capacity to adapt to diverse habitats, exhibit opportunistic and behavioral plasticity in humandominated landscapes (Bal et al., 2011; Srinivasaiah et al., 2012). Thus, it is essential to retain and protect existing patches of monoculture and remnants of natural habitats in landscapes such as Hassan.

Given that there are around 30 elephants at present, thinning or clear felling of monoculture refuges or removal of natural habitat remnants may force elephants to increase their use of coffee estates and agriculture fields, pushing them close to human habitations which may aggravate human–elephant conflict. It is essential to understand elephant movements, spatial factors influencing their use of habitat mosaics, and reasons for occurrence of human–elephant conflict to ensure conservation of elephants in human-dominated areas. The existing PA network in elephant range states constitutes a small percentage of area and a substantial elephant population range outside PAs in human-use areas. Therefore, a landscape-level management strategy must be employed to enhance the coexistence between people and elephants (Calabrese et al., 2017).

#### Acknowledgments

The authors thank the Karnataka Forest Department for permissions to carry out the study. The authors acknowledge the support from forest officers, particularly Mr. A. K. Singh, Chief Conservator of Forests, Hassan Circle; Mr. Ganesh S. Bhat, Indian Forest Service, Divisional Forest Officer, Hassan; Mr. M. L. Manjunath, Divisional Forest Officer, Hassan Circle; and Mr. Manoj Kumar, Chief Conservator of Forests, Madikeri Circle, for their cooperation and sharing information. The author also thank the Grama Panchayats of Mallapura, Kargodu, Yeslur, and Kodlipet and Hassan District Planters Association for their help and facilitating interactions with members and the public and the field assistants Rajkumar, Nisar, and Dinesh for their help in tracking elephants. The authors acknowledge the help of R. Raghunath with mapping, Dr. Sharachchandra Lele of Ashoka Trust for Research in Ecology and the Environment for shape files of village boundaries, Kalyan Varma and Ashwin Bhat for photographs, and inputs from M. D. Madhusudan, Ashni Kumar Dhawale, Divya Mudappa, and T. R. Shankar Raman and colleagues at Nature Conservation Foundation.

### **Declaration of Conflicting Interests**

The author(s) declared no potential conflicts of interest with respect to the research, authorship, and/or publication of this article.

### Funding

The author(s) disclosed receipt of the following financial support for the research, authorship, and/or publication of this article: This study received financial support from Elephant Family, UK; Whitley Fund for Nature, UK; Nilekani Philanthropies; and Oracle India.

### References

- Anselin, L., Syabri, I., & Kho, Y. (2006). GeoDa: An introduction to spatial data analysis. *Geographical Analysis*, 38, 5–22.
- Appayya, M. K., & Desai, A. A. (2007). Assessment of problems caused by elephants in Hassan district, Karnataka state.
  Report prepared for Project Elephant, MoEF, Government of India and Chief Wildlife Warden, Karnataka Forest Department, Karnataka State.
- Bal, P., Nath, C. D., Nanaya, K. M., Kushalappa, C. G., & Garcia, C. (2011). Erratum to: Elephants also like coffee: Trends and drivers of human–elephant conflicts in coffee agro forestry landscapes of Kodagu, Western Ghats, India. *Environmental Management*, 48, 263–275.
- Banerjee, A., & Madhurima, C. (2013). Forest degradation and livelihood of local communities in India: A human rights approach. *Journal of Horticulture and Forestry*, 5, 122–129.

- Blake, S., & Hedges, S. (2004). Sinking the flagship: The case of forest elephants in Asia and Africa. *Conservation Biology*, 18, 1191–1202.
- Calabrese, A., Calabrese, J. M., Songer, M., Wegmann, M., Hedges, S., Rose, R., & Leimgruber, P. (2017). Conservation status of Asian elephants: The influence of habitat and governance. *Biodiversity and Conservation*, 26, 2067–2081.
- Calenge, C. (2011). *Exploratory analysis of the habitat selection by the wildlife in R: The AdehabitatHS package*. Saint Benoist, France: Office national de la chasse et de la faune sauvage.
- Chamaille-James, S., Valeix, M., & Fritz, H. (2007). Managing heterogeneity in elephant distribution: Interactions between elephant population density and surface-water availability. *Journal of Applied Ecology*, 44, 625–633.
- Desai, A. A. (1991). The home range of elephants and its implications for management of the Mudumalai Wildlife Sanctuary, Tamil Nadu. *Journal of Bombay Natural History Society*, 88, 145–156.
- de Silva, S., Webber, C. E., Weerathunga, U. S., Pushpakumara, T. V., Weerakoon, D. K., & Wittemyer, G. (2013). Demographic variables for wild Asian elephants using longitudinal observations. *PLoS One.* doi:10.1371/ journal.pone.0082788
- Fernando, P., Prasad, T., Janakas, H. K., Ekanayaka, K. K., Nishantha, H. G., & Pastorini, J. (2015). The use of radiotracking data to guide development and manage elephants. *Wildlanka*, 3, 12–19.
- Fernando, P., Wikramanayake, E. D., Weerakoon, D., Jayasinghe, L. K. A., Gunawardene, M., & Janaka, H. K. (2005). Perceptions and patterns of human–elephant conflict in old and new settlements in Sri Lanka: Insights for mitigation and management. *Biodiversity and Conservation*, 14, 2465–2481.
- Garcia, C. A., Bhagwat, S. A., Ghazoul, J., Nath, C. D., Nanaya, K. M., Kushalappa, C. G., . . . Vaast, P. (2009).
  Biodiversity conservation in agricultural landscapes: Challenges and opportunities of coffee agroforests in the Western Ghats, India. *Conservation Biology*, 24, 479–488.
- Goswami, V. R., Madhusudan, M. D., & Karanth, K. U. (2007). Application of photographic capture and recapture modelling to estimate demographic parameters for male Asian elephants. *Animal Conservation*, 10, 391–399.
- Graham, M. D., Douglas-Hamilton, I., Adams, W. M., & Lee, P. C. (2009). The movement of African elephants in a human-dominated land-use mosaic. *Animal Conservation*, 12, 445–455.
- Graham, M. D., Notter, B., Adams, W. M., Lee, P. C., & Ochieng, T. N. (2010). Patterns of crop-raiding by elephants *Loxodonta africana* in Laikipia, Kenya, and the management of human elephant conflict. *Systematics and Biodiversity*, 8, 435–445.
- Granados, A., Weladji, R. B., & Loomis, M. R. (2012). Movement and occurrence of two elephant herds in a human-dominated landscape, the Bénoué Wildlife Conservation Area, Cameroon. *Tropical Conservation Science*, 5, 150–162.

- Hoare, R. E., & Du Toit, J. T. (1999). Coexistence between people and elephants in African savannas. *Conservation Biology*, 13, 33–639.
- Jathanna, D., Karanth, K. U., Kumar, N. S., Karanth, K. K., & Goswami, V. R. (2015). Patterns and determinants of habitat occupancy by the Asian elephant in the Western Ghats of Karnataka, India. *PLoS One*, 10, e0133233. doi:10.1371/journal.pone.0133233
- Jha, C. S., Dutt, C. B. S., & Bawa, K. S. (2000). Deforestation and land use changes in Western Ghats, India. *Current Science*, 79, 239–238.
- Karnataka Elephant Task Force. (2012). Report of the Karnataka Elephant Task Force submitted to the High Court of Karnataka. Retrieved from http://www.indiaenvir onmentportal.org.in/files/file/Report%20of%20the% 20Karnataka%20Elephant%20Task%20Force.pdf
- Kumar, M. A., Mudappa, D., & Raman, T. R. S. (2010). Asian elephant *Elephas maximus* habitat use and ranging in fragmented rainforest and plantations in the Anamalai Hills, India. *Tropical Conservation Science*, 3, 143–158.
- Kumar, M. A., & Singh, M. (2010). Behavior of Asian elephant (*Elephas maximus*) in a land-use mosaic: Implications for human-elephant coexistence in the Anamalai Hills, India. *Wildlife Biology in Practice*, 6, 69–80.
- Kumar, M. A., Vijayakrishnan, S., & Singh, M. (2018). Whose habitat it is anyway? Role of natural and anthropogenic habitats in conservation of charismatic species. *Tropical Conservation Science*, 11, 1–5.
- Lakshminarayanan, N., Karanth, K. K., Goswami, V. R., Vaidyanathan, S., & Karanth, K. U. (2015). Determinants of dry season habitat use by Asian elephants in the Western Ghats of India. *Journal of Zoology*, 298, 169–177.
- Leimgruber, P., Gagnon, J. B., Wemmer, C., Kelly, D. S., Songer, M. A., & Selig, E. R. (2003). Fragmentation of Asia's remaining wildlands: Implications for Asian elephant conservation. *Animal Conservation*, 6, 347–359.
- Madhusudan, M. D. (2003). Living amidst large wildlife: Livestock and crop depredation by large mammals in the interior villages of Bhadra Tiger Reserve, South India. *Environmental Management*, 31, 466–475.
- Madhusudan, M. D., Sharma, N., Raghunath, R., Baskaran, N., Bipin, C. M., Gubbi, S., . . . Sukumar, R. (2015).
  Distribution, relative abundance, and conservation status of Asian elephants in Karnataka, southern India. *Biological Conservation*, 187, 34–40.
- Manly, B. F. J., McDonald, L. L., Thomas, D. L., McDonald, T. L., & Erickson, W. P. (2003). *Resource selection by animals: Statistical design and Analysis for field studies*. London, England: Kluwer Academic.
- Market Research & Intelligence Unit Coffee Board. (2016). Data base on coffee (pp. 1–58). Retrieved from Market Research and Intelligence Unit, Coffee Board. http:// www.indiacoffee.org/Database/DATABASE\_Feb16\_I.pdf
- MoEF. (2017). Synchronized elephant population estimation, India. Retrieved from Project Elephant division, Ministry of Environment, Forests, and Climate Change, Government of India: http://www.indiaenvironmentportal.org.in/files/ file/Synchronized%20Elephant%20Population% 20Estimation%20India%202017.pdf

- Moss, C. J. (2001). The demography of African elephant (*Loxodonta africana*) population in Amboseli, Kenya. *Journal of Zoology*, 255, 145–156.
- Mudappa, D., Kumar, M. A., & Raman, T. R. S. (2014).
  Wildlife conservation in landscapes fragmented by plantation crops in India. In M. Rangarajan, M. D. Madhusudan, & G. Shahabuddin (Eds.), *Nature without borders* (pp. 178–214). Hyderabad and New Delhi, India: Orient Blackswan Pvt Ltd.
- Mudappa, D., & Raman, T. R. S. (2007). Rainforest restoration and wildlife conservation on private lands in the Valparai plateau, Western Ghats, India. In G. Shahabuddin & M. Rangarajan (Eds.), *Making conservation* work (pp. 210–240). Ranikhet, India: Permanent Black.
- Nyhus, P. J., & Tilson, R. (2000). Crop-raiding elephants and conservation implications at Way Kambas National Park, Sumatra, Indonesia. *Oryx*, 34, 262–274.
- Okello, M. M., Njumbi, S. J., Kiringe, J. W., & Isiiche, J. (2015). Habitat use and preference by African elephant outside of the protected areas, and management implications in the Amboseli landscape. *International Journal of Biodiversity and Conservation*, 3, 211–236.
- Osborn, F. V., & Parker, G. E. (2003). Towards an integrated approach for reducing the conflict between elephants and people: A review of current research. *Oryx*, *37*, 80–84.
- Pastorini, J., Nishantha, H. G., Janaka, H. K., Isler, K., & Fernando, P. (2010). Water body use by Asian elephants in Southern Sri Lanka. *Tropical Conservation Science*, 3, 412–422.
- Pillay, R., Johnsingh, A. J. T., Raghunath, R., & Madhusudan, M. D. (2011). Patterns of spatiotemporal change in large mammal distribution and abundance in the southern Western Ghats, India. *Biological Conservation*, 144, 1567–1576.
- R Development Core Team. (2018). R: A language and environment for statistical computing. 3.5.1 Version. Vienna,

Austria: R Foundation for Statistical Computing. Retrieved from http://www.R-project.org

- Roever, C. L., van Aarde, R. J., & Leggett, K. (2012). Functional responses in the habitat selection of a generalist mega-herbivore, the African savannah elephant. *Ecography*, 35, 972–982.
- Rood, E., Ganie, A. A., & Nijman, V. (2010). Using presenceonly modelling to predict Asian elephant habitat use in a tropical forest landscape: Implications for conservation. *Diversity and Distributions*, 16, 975–984.
- Shannon, G., Mackey, R. L., & Slotow, R. (2013). Diet selection and seasonal dietary switch of a large sexually dimorphic herbivore. *Acta Oecologica*, 46, 48–55.
- Sitompul, A. F., Griffin, C. R., Rayl, N. D., & Fuller, T. K. (2013). Spatial and temporal habitat use of an Asian elephant in Sumatra. *Animals*, *3*, 670–679.
- Srinivasaiah, N. M., Anand, V. D., Vaidyanathan, S., & Sinha, A. (2012). Usual populations, unusual individuals: Insights into the behavior and management of Asian elephants in fragmented landscapes. *PLoS One*, 7, e42571. doi:10.1371/ journal.pone.0042571
- Sukumar, R. (1990). Ecology of Asian elephant in southern India—II. Feeding habits and crop raiding patterns. *Journal of Tropical Ecology*, 6, 33–55.
- Vijayakrishnan, S., Kumar, M. A., Umapathy, G., Kumar, V., & Sinha, A. (2018). Physiological stress responses in wild Asian elephants *Elephas maximus* in a human-dominated landscape in the Western Ghats, southern India. *General* and Comparative Endocrinology, 266, 150–156.
- Webber, C. E., Sereivathana, T., Maltby, M., & Lee, P. C. (2011). Elephant crop-raiding and human–elephant conflict in Cambodia: Crop selection and seasonal timings of raids. *Oryx*, 45, 243–251.
- Zar, J. H. (1999). *Biostatistical analysis*. Englewood Cliffs, NJ: Prentice Hall.